Revitalisation of Bexleyheath Town Centre:

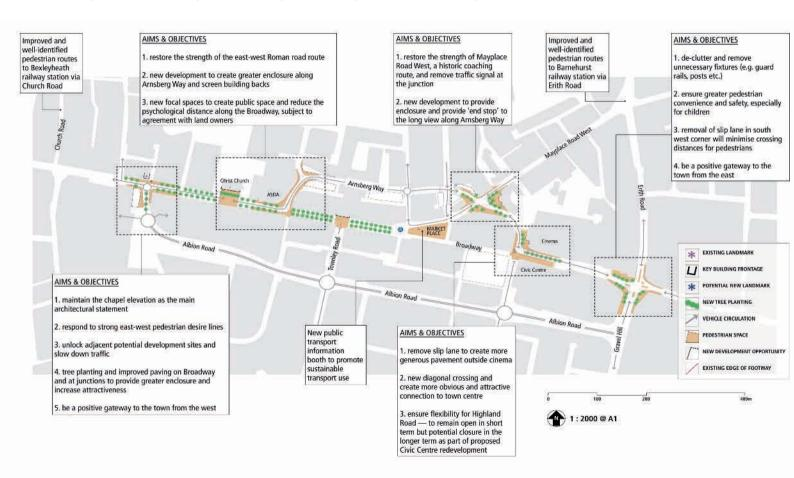
An area-based major scheme for transport and public realm improvement



Conceptual Master Plan and Outline Design Principles



Conceptual master plan: transport and public realm improvement



What's the purpose and nature of the scheme?

The London Borough of Bexley has embarked upon the design of an exciting scheme to further revitalise Bexleyheath town centre. This scheme, supported by the Mayor of London, focuses on transport and public realm improvement.

Bexleyheath is the Borough's strategic town centre and is designated as a major town centre within the London Plan. Although it is considered one of the most viable town centres in London, there are many opportunities that need to be taken up to help the town centre adapt and change to achieve its full potential. These opportunities cover both the day-time and evening economy. The current Area-Based Scheme, following Transport for London's design principles, aims to address this objective.

Specialist consultants appointed by the Council have produced their Interim Report. The main features are:

- A comprehensive public realm improvement of the centre focusing on a suitable shared space concept along the Broadway from its junction with Church Road to its junction with Gravel Hill/Erith Road, together with new public spaces for people to spend time, introduction of high-quality paving, street lighting and street furniture, and tree planting.
- Removal of clutter and barriers to pedestrian movement and improvement of the road junctions at Trinity Place

- and along Arnsberg Way, including the potential removal of several sets of traffic lights.
- Creation of a safe, pleasant and visible walking route from the town centre to Bexleyheath and Barnehurst railway stations, with clear signage and lighting.
- Improvement of bus shelters at Market Place, including real-time information on bus arrivals and setting up a public transport information booth.

This major 'Area-Based Scheme' is set within the context of two previous studies – the Bexleyheath Development & Improvement Framework and the Bexleyheath Night Vision Strategy – that were adopted by the Council in December 2009.

The consultants' Interim Report on a Conceptual Master Plan and Outline Design Principles is available for reference in Bexleyheath Central Library, along with a display of some drawings of the scheme. The report can also be seen at the Council's website under 'consultation material'

Feedback from this consultation will prove useful in formulating the consultants' Final Report on the Conceptual Master Plan. The next step is to move to detailed design, which will involve further public consultation.

How will the scheme be funded?

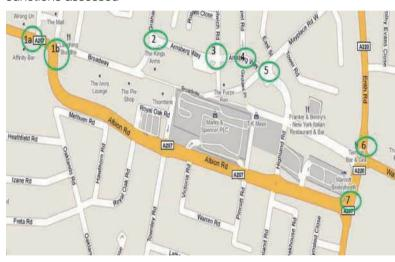
The Council has secured the approval of Transport for London to take forward the scheme to revitalise Bexleyheath Town Centre. Funds for the planning and design of the scheme have already been secured. And a further sum of over £3m is expected to be available after the detailed design stage and, with further approval from the Mayor of London.

Previous studies for the town centre identified a number of new development opportunities in Bexleyheath. It is intended that private sector investment will contribute to the cost of some components of the present scheme. The proposed Bexley First Project, involving the redevelopment of the Council's civic offices (to be financed by the Council and its partners), is also expected to provide a catalyst for the revitalisation of the town centre.

Some elements of the Master Plan

(Whilst integrating engineering and urban design principles, these are conceptual at this stage and will be subject to detailed design including safety audit)

Junctions assessed



Suggested conceptual redesign of Albion Road approach, junction with Broadway and public realm improvement on Broadway







Heritage Buildings / Local Landmarks







New pavings



Gateway feature





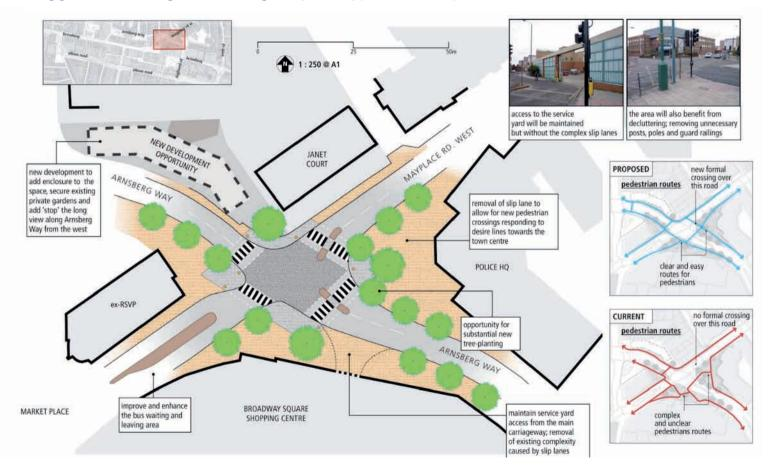




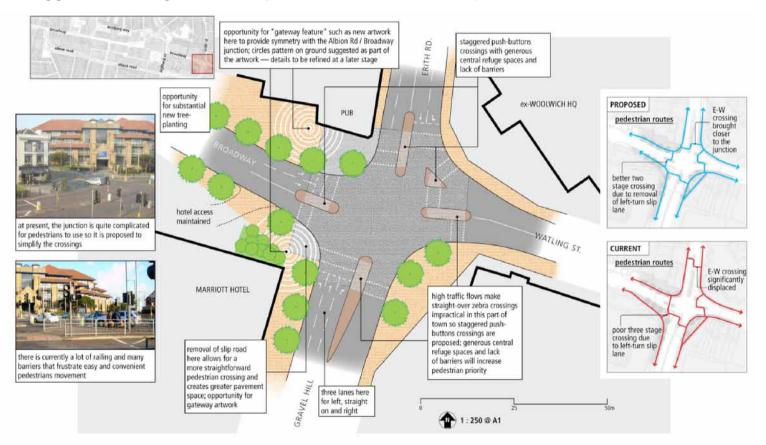
New Trees



Suggested redesign: Arnsberg Way / Mayplace West junction



Suggested redesign: Broadway / Erith Road / Gravel Hill junction





For further information on this scheme please contact Richard Hawkins, Head of Transport and Traffic Services email: TransportandTraffic@bexley.gov.uk

If you would like to know more about the services the Council provides, or would like either a translation of this document or the information in a different format, please call our Customer Contact Centre on 020 8303 7777 and press 0, quoting reference: 604078/10.10

